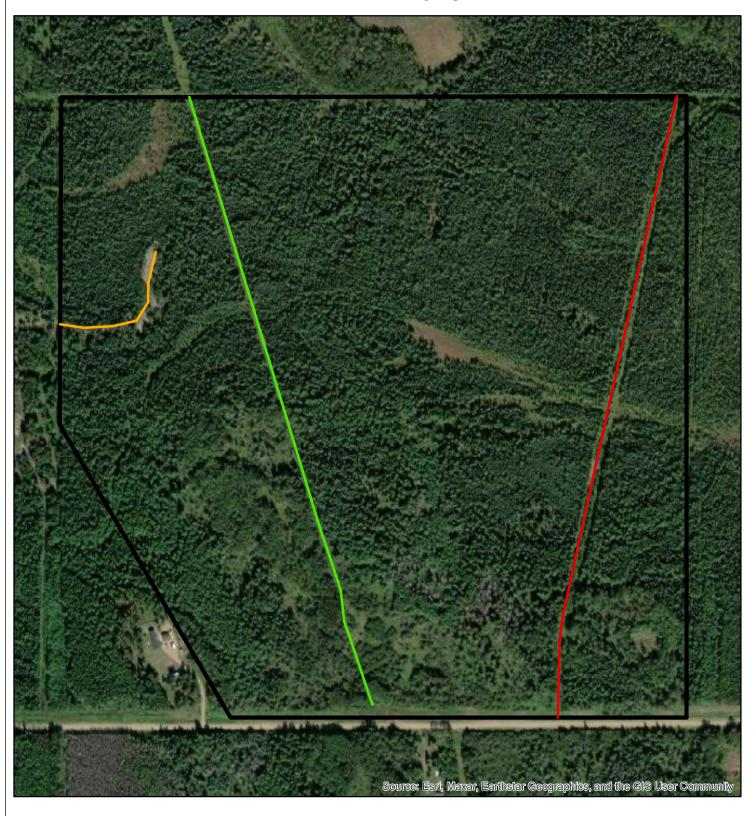
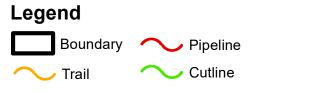


Sundew Conservation Land Trails



125

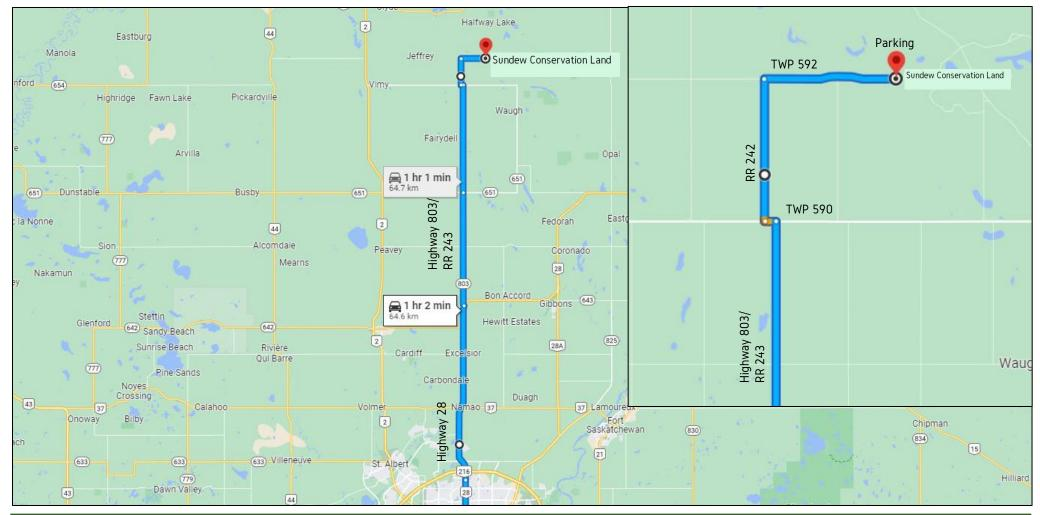
250





500 Meters





Directions to Sundew Conservation Land from Edmonton:

Go north on highway 28. Turn left (becomes north) onto Highway 803/Range Road 243. Turn left (west) onto Township Road 590, then make an immediate right (north) onto Range Road 242. Turn right (east) onto Township Road 592. Sundew will be on the left (north) side of the road in 2.7 km. There is no designated parking area. Roadside parking is available subject to the Alberta Traffic Safety Act and local bylaws - there must be clear space for the passage of other vehicles and a clear view of the parked vehicle for 60 metres in each direction. Peace Officers may issue fines if they deem your vehicle to be an obstruction to the passage of other vehicles. Please follow all signs and visiting guidelines.